

# **City Parks and Gardens**

Take a break from the urban bustle and hustle and discover cozy, green corners right in the city center.

The history of these parks goes back to the 18th century, and today they are still places to relax, meet friends and enjoy various events.

Walk the promenade at Hviezdoslavovo **námestie** 1 in the heart of Bratislava, with its alleys, fountains and plenty of occasions for celebration. Stop by the park at Šafárikovo námestie 2 with the Duck Fountain, or sit on the grass of the Medical Garden 3, where performances take place. There is also a children's playground and a café to enjoy.




**Grassalkovich Garden 4** surrounds **Q** equestrian statue a historical palace, which is now the residence of the President of Slovakia. Its highlight is the row of trees planted by the heads of states during their visits.



Theresa, a place for children to have fun, outdoor exhibitions of modern art





Sad Janka Kráľa 5 on the right bank Statues depicting the of the Danube is the oldest public park in Central Europe. It was established in 1774-1776. The park has walkways shaded by trees and spacious meadows. Growing here are plane trees over two centuries old, together with exotic trees. A stay in this green oasis is often accompanied by the sound of melodies from different musical genres.

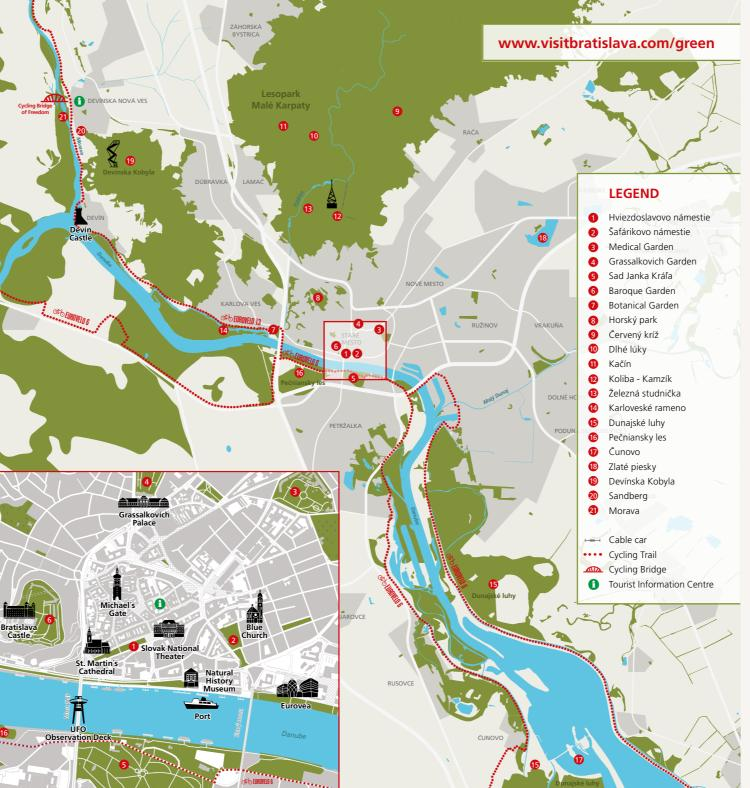


zodiac signs, a gazebo

- Relax in the green area near **Bratislava** of exhibit at the Museum Castle 6 overlooking the city. Visit also the Baroque garden of the castle, reconstructed according to designs used during the reign of Maria Theresa.
  - of History of the Slovak National Museum, castle restaurant, cultural and culinary events
- **The Botanical Garden 1** located on the Danube waterfront soothes the soul and provides a feast for the eyes. Here you can find all colors of flowers, trees from all over the world and exotic plants in greenhouses. A garden with 120 different kinds of roses offers a spot for fragrances









# The Forest in the City

In just a few minutes find yourself in the silence of nature, walking on forest roads and green meadows.

Horský park 3 established in a virgin Deratislava's oldest forest is located in the heart of Bratislava. It is the ideal place for walks or sports. Learn about the history of the park along the educational trail and then have a snack at the 130-year-old historical forester's house.

playground, outdoor statue gallery, educa-

The Bratislava Forest Park is part of the Little Carpathians, a protected landscape area and an oasis of green for nature and sport enthusiasts, a popular destination for family excursions, a place to picnic with friends and a secret hideaway for romantic souls. There are

different areas within the forest park to pleasantly relax, along with restored forest paths, gazebos, playgrounds and adventures at Červený Kríž (9), Dlhé Lúky 10 and Kačín 10.



Experience true, back





tion of the forest park is Kamzík (439 with lift, treetop rope meters) (2), whose television tower is course featuring 42 perched on the peak of the ridge. Take in obstacles, World War I a panoramic view of the surrounding area era artillery bunker either from the tower revolving restau-





rant or the 15-meter-high wooden view

tower, or from the cable car that runs

between Kamzík and Železná studnička.

Exercise at the outdoor fitness park, hike

along the park's marked trails or try out

mountain bike trails.



**Železná studnička 1** is a recreational Partizánska Lúka freecenter located in the valley of the Vydrica brook. This brook was part of a system of four lakes that used to drive nine water mills, of which the eighth in line, Klepáč, has been preserved. The reconstructed mill serves refreshments and has activities for children. You can also lounge on a boat at Lake 4.

time center offers a fitness park, sports fields, picnic benches with gazebos and fireplaces, a natural amphitheater and an education trail.

## Connect to free wifi VisitBratislava





### **ENJOY EVEN MORE**

- → Unlimited travel by public transport
- → Free admission to selected museums and galleries
- → Free guided walking tour and other discounts up to 50 %

# Follow us

- **II** Visit Bratislava @ @visitbratislava
- Visit Bratislava



**Tourist Information Centre** Klobučnícka 2 SK-811 01 Bratislava

**Photo:** R. Vrlák, B. Molnár, BKIS, M. Velček, MS Agency, P. Kováč,

Divoká Voda, tikdnv.sk **Map:** MAPA Slovakia Editor s.r.o.

**Bratislava Tourist Board** 

Tourist Information Centre



# **Along the Danube Banks**

A refreshing part of the city center is the Danube with attractive promenades along both its banks.

Take a stroll along the waterfront, dis- Observation deck and cover the sculptures of personalities and works of art, walk to the other side of the river along Bratislava's four bridges, lie down on the lawn in front of Eurovea and taste local specialties at restaurants overlooking the river. Visit the Botanical Garden 7 at Lafranconi Bridge and then continue to Karloveské rameno 14 a natural water sports paradise where watercraft can be rented.

Relax in the green belt between the bridges Starý most and Most SNP on the right bank of the Danube or enjoy the summer on the Magio Beach. Finally, let the waves lull you to sleep at one of the botels docked on the Danube.



café on the bridge Most SNP, Museum of Natural History at Vajanského nábrežie, Waterworks Museum near Karloveské rameno



perience a cruise u er Bratislava's brid n a boat sailing eit novo. You can a ke a boat to Aust



The greater Bratislava region offers something for nature enthusiasts and people who enjoy water sports, too.

Rusovce Park near

the mansion. Gerulata

Rusovce - a Roman

archaeological site,

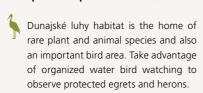
a modern art gallery

Danubiana situated on

a peninsula and artifi-

cial rafting channel in

Part of the **Dunajské luhy (b** protected landscape area along the Danube lies within the borders of the capital city. The floodplains and forests along the river run from the Old Town, at the forest **Pečniansky les**  on the right bank and continue past the Petržalka dam at Jarovské Rameno, Lake Rusovce and Lake Čunovo before reaching the Divoká Voda white water rafting sports complex at Čunovo 0.



See also the recreational areas by the lakes, that are located directly in the city, such as **Zlaté piesky** 18 , Kuchajda and Veľký Draždiak. Relax under the trees, invigorate yourself in the water, ride a jet boat, learn to water ski or try extreme wakeboarding.

More tips on green zone activities: www.visitbratislava.com/green



# **Protected Area by the Morava**

The former Iron Curtain limited human impact along the Morava River, conserving precious natural wealth.

original trees, the

cycle bridge across

the Morava between

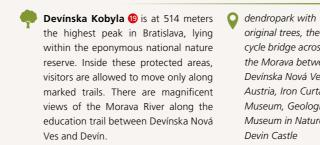
Austria, Iron Curtain


Museum, Geological

Museum in Nature.

Devin Castle

Devínska Nová Ves and





The Morava River basin a preserved complex of floodplain forests, meadows and oxbow lakes. This ecosystem has become a refuge for rare plant and animal species. Observe birds and follow the river along Slovakia's longest educational trail with 39 stops. Cyclists are also welcome here.



From the city center there are connections to two international bicycle trails: Danube Cycle Trail (Eurovelo 6) and Iron Curtain Trail (Eurovelo 13). Enjoy the forest Pečniansky les on the Petržalka side of the Danube and continue toward Austria. You can also reach Devin Castle by bicycle and continue on to the cross-border cycle bridge at Devínska Nová Ves. In the opposite direction from the center of Bratislava, the cycle trail runs along the Danube embankment to Čunovo and then to Hungary.



pathians Cycle Trail network.

Information about

cycle trails:

## **Bicycle rentals:**

→ Pri Suchom mlyne 84 www.bratislavabikepoint.com

→ Michalská 9 www.citvrental.sk

→ Istrijská 49 www.tikdnv.sk

www.slovnaftbaik.sk







